### **RETAIL/MEDICAL/FOOD/QSR**


# **13B KNOLLS CRESCENT**

Between Knolls Crescent and Kappock Streets

**RIVERDALE** 

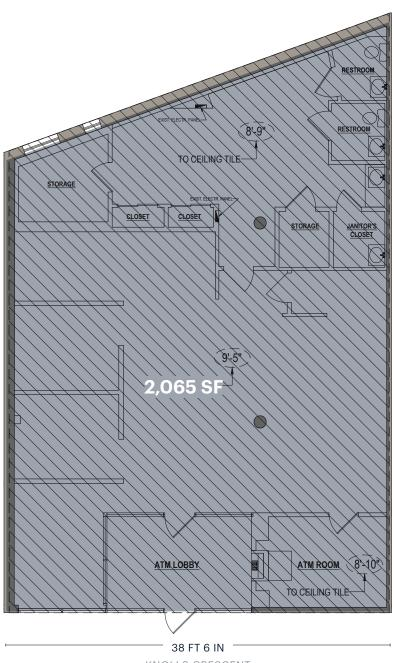
BRONX | NEW YORK





### **SPACE DETAILS**

#### **GROUND FLOOR**



**LOCATION** 

Between Knolls Crescent and Kappok Streets

SIZE

Ground Floor 2,065 SF

**FRONTAGE** 

Knolls Crescent 38 FT 6 IN

**CEILING HEIGHTS** 

Ground Floor 12 FT

**STATUS** 

Currently vacant

**POSSESSION** 

**Immediate** 

**TERM** 

Negotiable

**RENT** 

Upon request

**CO-TENANTS** 

Rite Aid, Ben's Market, and Nails & Bubbles

**NEIGHBORS** 

Riverdale Community School, John F. Kennedy High School Campus, In-Tech Academy, Riverdale Medical Associates, Evenly Orthodontics

**COMMENTS** 

Former Chase Bank

Great frontage exposure

On-site parking

Retail, medical fitness, offfice and

food uses considered

Venting possible for food uses

Space has existing gas lines

Over 73,000 residents within 1-mile

radius

Strong neighborhood density with

many educational and medical

facilities

#### **TRANSPORTATION**

2022 Ridership Report

### **Kappock Street/ Knolls Crescent**

Annual	1,930,091
Weekday	6,350
Weekend	5,764
	,

8x 20	Annual	110,03
3	Weekday	43
	Weekend	

4,857
1,035
768
•


160,605
510
568


KNOLLS CRESCENT

### **ADDITIONAL PHOTOS**

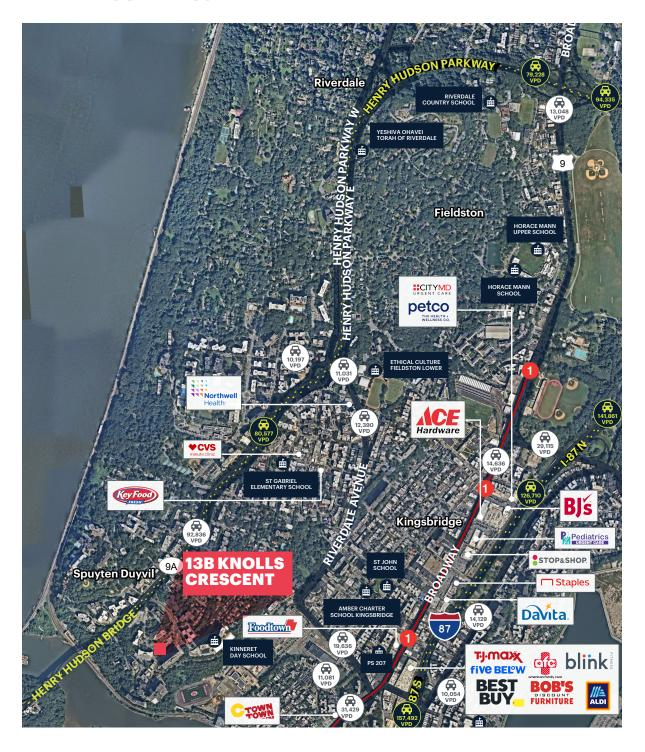








### **AREA DEMOGRAPHICS**



## ESTIMATED DAYTIME POPULATION

.25 mile	6,254
.5 mile	12,472
1 mile	73,258

## AVERAGE HOUSEHOLD INCOME

.25 mile	\$152,512
.5 mile	\$109,541
1 mile	\$96,468

### **TOTAL HOUSEHOLDS**

.25 mile	3,279
.5 mile	5,272
1 mile	30,164

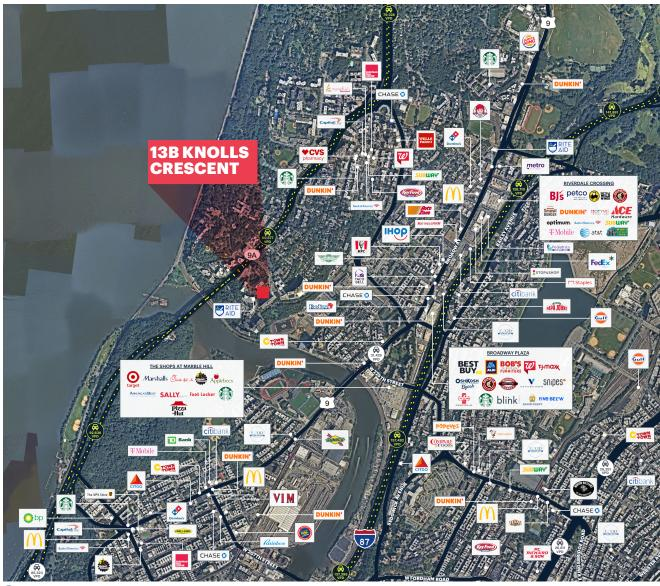
### **TOTAL APPAREL**

.25 mile	\$10,015,841
.5 mile	\$13,113,071
1 mile	\$70,235,419

### **FOOD AT RESTAURANTS**

.25 mile	\$16,802,3681
.5 mile	\$20,550,319
1 mile	\$105 852 548

### **AREA RETAIL**



### CONTACT EXCLUSIVE AGENTS

### **MICHELLE ABRAMOV**

michelle@ripcony.com 718.336.2652

### **GREG BATISTA**

gbatista@ripcony.com 516.342.8277



